# Highland Village Tentative Map (WTM20-004) Washoe County Planning Commission Public Hearing November 16<sup>th</sup>, 2020 at 6:30 P.M.

## **Project Summary**:

- A Tentative Map for a 215 Single Family project including a Common Open Space Development; and
- A Directors Modification to allow finish grades to vary more than 10' in height from existing ground.
- This is a 55.1 acre site is accessed from Highland Ranch Parkway. It is zoned a mix of HDS and Open Space. Proposed density is 3.9 homes per acre.

### Project Team

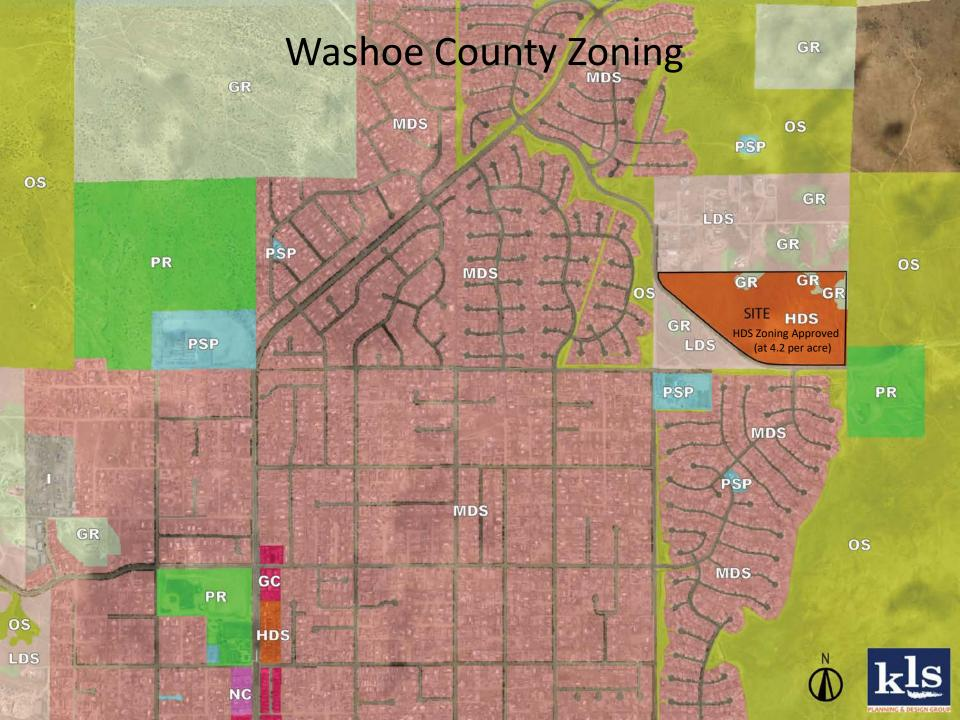
Developer – Regal Holdings of Nevada Ray Pezonella & Ron Bath

Civil Engineer - Odyssey Engineering Frank Bidart, P.E.

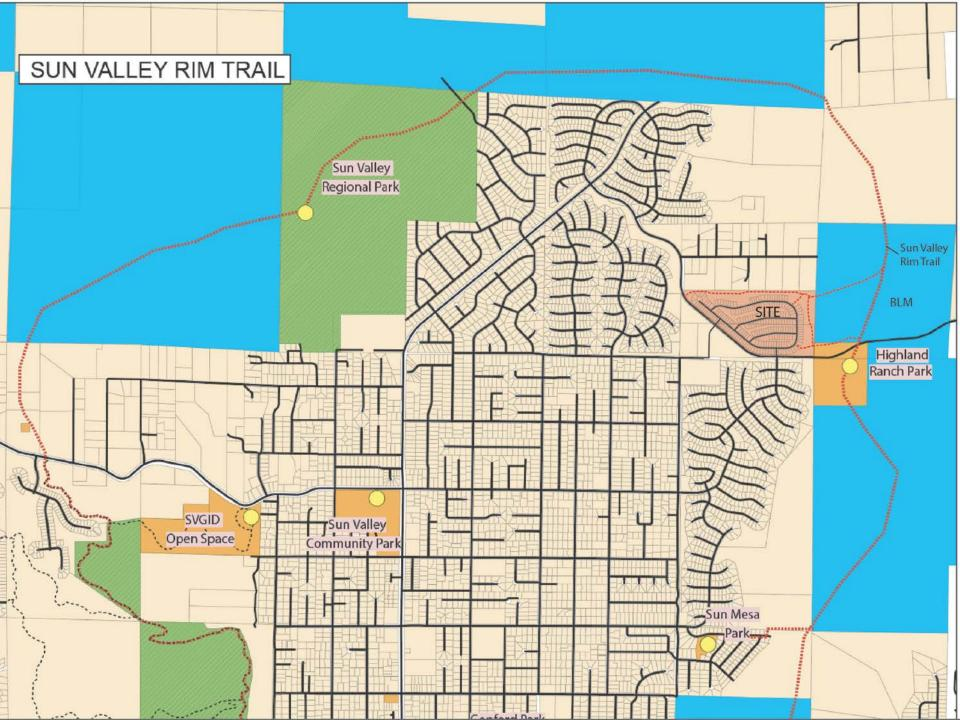
Land Use & Community Planning - KLS Planning & Design John Krmpotic, AICP



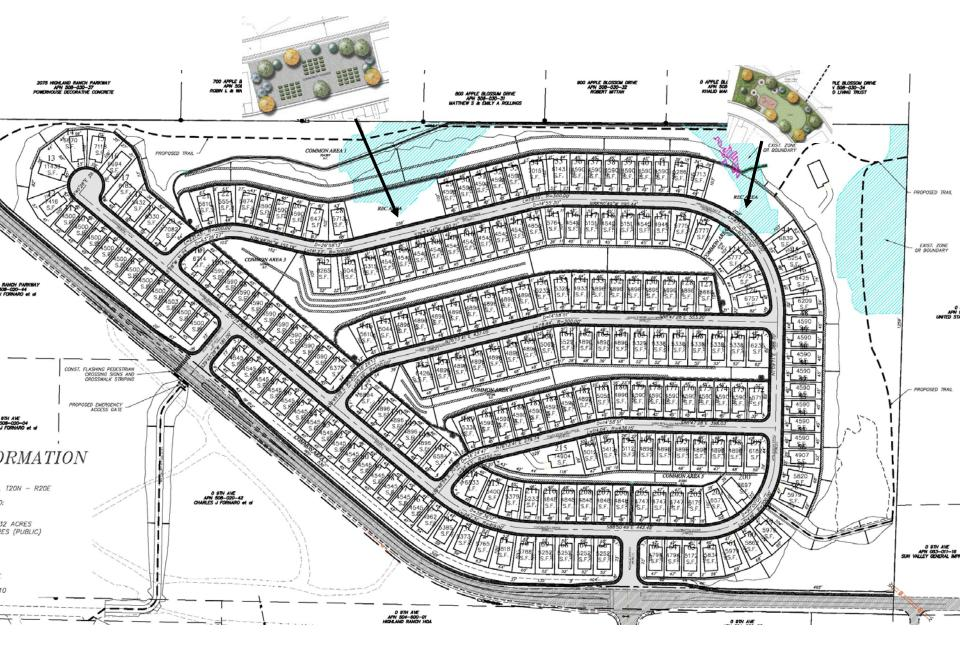












### COMMUNITY PARK CONCEPT

HIGHLAND VILLAGE - COMMON AREA #7 SCALE: 1" = 40'



### COMMUNITY GARDEN CONCEPT

HIGHLAND VILLAGE - COMMON AREA #6

SCALE: 1" = 40'

